Mountain "a Gift to the Earth."

mountain was often considered

a sacred site, and its distinctive

features were believed to have

from generation to generation,

including Table Mountain, with the

intertwining the natural world,

fabric of their cultural identity.

As custodians of the land, the

Khoi-San people lived in harmony

with the environment, utilising

various purposes. The foothills

and slopes of Table Mountain

In 1497, a Portuguese explorer,

provided an abundance of flora and

fauna, supporting the Khoi-San's

Vasco de Gama, reached Mossel

Bay a few days after reaching St

Helena up north. It is here that

the mountainous terrain for

traditional ways of life.

been inhabited by their God (Tsui or

Goab). The Khoi-San had a rich oral

President Nelson Mandela declared Table

A climactic backdrop to the Southern Atlantic Ocean, Table Mountain, with its unique flat-topped formation, is an enduring testament to the intersection of nature, culture, and human curiosity. We invite you to embark on a multidimensional journey, traversing the inclines of Table Mountain to explore its profound impact on society, delve into the layers of history etched into its ancient rocks, unravel the geological marvels that shape its iconic silhouette, and understand the magnetic allure that has made it a global tourism magnet.

Beyond its towering peaks and undulating valleys, Table Mountain has been an intrinsic part of the socio-cultural fabric of the Cape Town region for centuries. Acknowledging how this natural landmark has played a pivotal role in shaping communities, influencing local identities, and acting as a cultural cornerstone is thought-provoking. From indigenous connections to contemporary expressions, Table Mountain's social impact is as philosophical as diverse.

Table Mountain National Park (TBNP) stands out as a distinctive national park due to three key features:

- It is an **urban** national park because it sits within a city, providing recreational and green space for residents and visitors. Urban parks, also known as municipal or public parks, serve as communal areas for various leisure activities, from walking and picnicking to relaxation. They offer unique experiences shaped by natural and cultural elements and vibrant social communities.
- TBNP proudly holds the UNESCO World Heritage Site title, acknowledging its unique cultural and physical significance.
- It claims its spot among the Seven Wonders of Nature, alongside the Amazon, Ho Long Bay, Iguazu Falls, Jeju Island, Komodo, and PP Underground River

As a beacon drawing visitors from across the globe, Table Mountain has become an iconic symbol of tourism. It encompasses lavers of attraction and is a destination of choice for travellers seeking adventure, natural beauty, and cultural enrichment



Unearthing the Stories of Table Mountain

It's hard to imagine whose first footsteps were the first to walk across the mountainous Cape. One begins to ask questions like, "Who was the first to set eyes on Table Mountain?" "Who was the first human being to climb its rocky slopes?" and "What did they think when they saw it?". There's plenty of evidence and written history of interaction with Table Mountain; however, it's critical to recognise and respect the indigenous people and even pre-human inhabitants who explored this land.

In this case, it is as simple as looking at the footsteps. Tracks are fully exposed in rocks known as aeolianites, consolidated coastal rock formations of lithified windblown sand. One could say they are sand dunes cemented in time. South Africa is often referred to for its pre-historic beauty because of the vast amounts of fossil evidence of early human evolution and our ancient homo sapien ancestors. The oldest modern human footprints, popularly known as "Eve's footprints," were discovered

It is suspected that further hominin ichnofossils (modern human ancestor fossil traces) ranging in age from 400,000 years to more than 2 million years are still waiting to be discovered on the Cape south coast.

in Langebaan (near Cape Town),

dating back 117,000 years.

The Khoikhoi dispersed in fear of the never-before-seen weapons. Then, there were the indigenous Khoi-San people, the first human beings to witness the majestic presence of Table resilient communities of huntergatherers, with roots stretching back thousands of years, not only observed the mountain's towering silhouette but also formed a profound cultural and spiritual connection with it and the surrounding land. They named the mountain 'Hoerikwaggo', meaning 'Mountain in the Sea'. It featured prominently in their oral traditions, myths, and rituals. The

A drawing made in 1634 by the English traveller Peter Mundy depicts a tent for sick passengers and sailors along the shore next to the fresh-water stream.

the European ships took fresh water onboard. They crossed paths with

the Khoikhoi, who grew angry that the Europeans had taken fresh water

without asking the chief's permission. The Khoikhoi retaliated with armed

force as the Europeans fled back on board their ships and fired cannons.

Portuguese navigator **Antonio de Saldanha** entered Table Bay after being separated from two other vessels in a true Cape storm in 1503. To determine their position, they decided to climb Table Mountain. He named it "Taboa da Caba", meaning 'Table of the Cape' whilst becoming the first European to

Thereafter, sailors searched the stormy waves for the flat-topped mound, which meant a safe harbour. In celebration, it became a tradition for all ships coming from Europe to reward the first person to spot Table Mountain with ten gulden and half a dozen bottles of wine. At the first sighting, the ship's bell was rung, and each crew member enjoyed a glass of brandy.

From 1591 onward, British, Dutch and French ships started entering and anchoring in Table Bay. In 1652, the **Dutch East India Company (VOC)** established a refreshment station at Table Bay. Although the VOC initially prohibited colonial settlement, the inability to sustain enough food at the fort prompted the company to eventually grant land and freedom to those willing to undertake the endeavour. The VOC exercised strict control over produce, marketing, and interactions with indigenous people. Officially excluded and segregated, the indigenous inhabitants began to prove helpful to colonists early on, integrating to some extent despite enduring deep mistrust and denigration. The second half of the century saw three 'Khoi' wars, with the first occurring in 1659, solidifying their dependence on settlers

Table Mountain is also known as Camissa, meaning 'Place of Sweet Water'. Five streams run down different sides of the mountain: Varsche (Fresh) River, consisting of three smaller streams on the front of the mountain (the Platteklip, the Silver and Capel Sluit); Liesbeek on the eastern slopes; Diep and Spaanschemat streams flowing southeast towards False Bay; and Disa, the largest stream draining southwards into Orange Kloof before debouching at Hout Bay.

In 1799, American sailor Joshua Penny hiked up Table Mountain, and only descended 14 months later. He had been pressured into the British Navy and arrived in False Bay for the Battle of Muizenberg in 1795. He deserted to the Dutch and then escaped inland. He carried two loaves of bread, a calabash of brandy, and a flint up the mountain. Penny lived in a cave two-thirds of the way up the mountain, "in a cavern which secured me from storms, near a spring of good water". He lived off the land, hunting antelope and rock hyrax, collecting honey and bulbs, and brewing herbal beer. "I had become perfectly reconciled to my condition - had an abundance of meat, sorrel, honey and water: and every night could sing my song with as much pleasure as at any period of my life. In fine, I never enjoyed life better than while I lived among the ferocious animals of Table Mountain: because I had secured myself against the more sayage English." One day when he noticed only one trading ship in Table Bay, and no British ships, he descended the mountain. He continued to attempt a trip back to America on board the merchantman, he "marched through the town gaze obliquely at me as long as I could see them. The boat was coming to the shore as I approached it, with two men and the captain, as I supposed. I tried my power of speech to prepare myself. The captain landing advanced guardedly towards me, I stepped up to meet him and asked if he wanted to ship a man? He was surprised to hear me speak, and asked, What in the name of God are you! man or beast?" Penny found out that the military ship from which he was hiding had sunk in Table Bay 14 months prior.






Table Mountain Aerial Cableway Upper Cable Station Restaurant and Curio Shop Maclear's Beacon **Kloof Corner**

Deer Park **Kloof Nek Parking**

Silverstream Waterfall Oppelskop Fire Lookout

12. Hely-Hutchinson Reservoir

14. Valley of Isolation Lookout Point

2 - India Venster to Upper Cable Station (2.9km, point-to-point)

with the India Venster Route, a challenging trail combining breathtaking scenery with a touch of rock scrambling. The hike finishes atop the mountain, a short, flat walk from the Upper Cable Car Station.

3 - Kloof Corner Steps

The Kloof Corner steps are a distinctive section of the Kloof Corner Trail. These steep, rugged stairs form a tiresome but wholesome ascent along the Corner steps, they are treated to awe-inspiring views of the city, Camps Bay, the 12 Apostles, and Lion's Head.

4 - Pipe Track from Kloof Nek

(9.5km, out & back) Named after the water pipe that runs parallel to the trail, the Pipe Track provides a leisurely and picturesque route for hikers. Hikers can enjoy the sea breeze as they walk the well-maintained trail on the lower slopes of the

Hiking Table Mountain

Embark on a thrilling journey of discovery as you explore Table Mountain's diverse hiking options. Whether you're an experienced trekker seeking a challenge or a casual hiker searching for scenic strolls, Table Mountain welcomes all levels of adventurers.

1 - Platteklip Gorge to Upper Cable Station (2.9km point-to-point) For those seeking a direct route to the summit, the Platteklip Gorge Trail is the classic ascent. This challenging trail zigzagging up the mountain face is the oldest hike up Table Mountain.

Indulge your adventurous spirit

(1.9km, out & back)

trail. As hikers navigate the Kloof

western side of Table Mountain.

5 - Skeleton Gorge (5.1km, out & back)

Immerse yourself in the lush greenery of Skeleton Gorge, starting your hike in the enchanting Kirstenbosch Botanical Gardens. This single, rocky track leads you through indigenous forests, climbing ladders, crossing streams and waterfalls, culminating in a stunning view from the summit.

6 - Kasteelspoort to Diving Board (4.7km, out & back)

Generally considered a challenging route but worth it for the views at the top.

7 - Devil's Peak via

Saddle Rock (5.6km, out & back) A short and steep, but rewarding path to conquer Devil's Peak. This hike is known to be harder than lions head but easier than Platteklip hike.

Other popular hiking routes on other sides and/or sections of the mountain (not shown on map):

Hoerikwaggo Trails (13.2km) For a multi-day hiking adventure, explore the Hoerikwaggo Trails within the Table Mountain National Park. These trails offer a unique opportunity to traverse the entire length of Table Mountain, showcasing diverse ecosystems and providing a deeper connection with nature.



info@lalilu.co.za | https://lalilu.co.za +27 82 87 66 160 Deutsch | English









+27(0)76-2455-880



+27 79 337 2443 | www.skydiving.co.za

FISH ON THE ROCKS



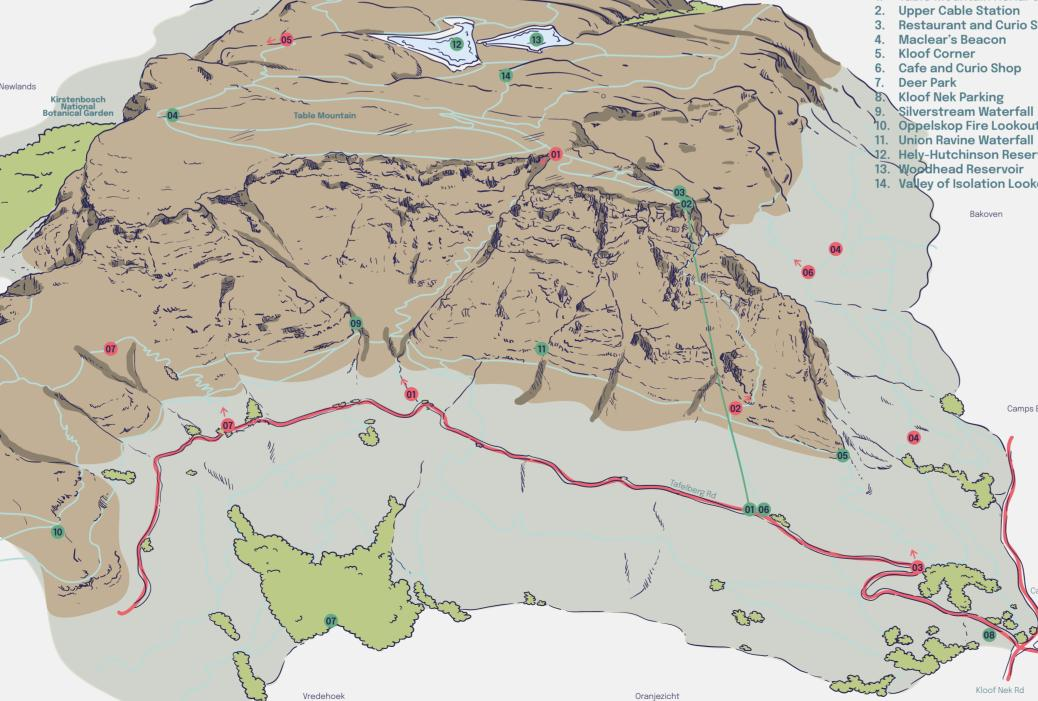
Great fish & chips, calamari and prawns in Hout Bay...





Open 365 days • all cards accepted serving EVERY day until ± 7.30pm **All Groups Welcome !!!**

021 790 0001 info@fishontherocks.com www.fishontherocks.com



V&A Waterfront, Shop 156, The Wharf Centre

iziko
museums of
South Africa


KARIBU

Traditional South African menu

with Award-winning wines and the

best view in Cape Town


(Please follow the basic safety rules on the back of this brochure, as the mountain can be dangerous to those who are unprepared or inexperienced)



Did you know?

Table Mountain is one of the oldest mountains in the world.

It is 6 times older than the Himalayas.





A view of Camps Bay and the 12 Apostles.



The 2 cable cars appearing from the mist.



The classic Table Mountain view from Blouberg.

The Geological Evolution of Table Mountain

Table Mountain is more than just a silhouette; it is a geological marvel that has captivated the imaginations of scientists, nature enthusiasts. and tourists alike. Comprising a unique blend of ancient rocks, diverse formations, and a rich geological history, Table Mountain is a testament to the dynamic forces that have shaped the Earth over millions of years.

The geological story of Table Mountain begins approximately **600 million** years ago during the Precambrian era. This area was the edge of an ancient continent meeting an ancient sea. The mud and muddy sands deposited on the bed of this ancient sea eventually solidified into the Malmesbury shales, the foundational bedrock of the area, About 540 million years ago, the movement of continents forced molten rock from the Earth's crust into the Malmesbury shales, giving rise to the Cape granite that underlies parts of the region. Over the next several million years, tectonic forces and continental collisions led to the uplift of the Malmesbury shales and Cape granite, forming a flat plain that evolved into an inland sea and river delta. The sedimentation process continued, resulting in the Cape Supergroup, a sequence of nearly horizontal layers of shale and sandstone. Table Mountain itself is composed of the bottom layers of the Cape Supergroup. Subsequent geological events, including the folding and uplifting caused by the collisions that formed Pangaea, shaped the landscape into the iconic mountain we see today.

One of Table Mountain's distinctive features is its flat-topped summit, which results from a combination of geological processes. The primary force behind this unique shape is believed to be the erosion of softer rocks surrounding the mountain, leaving behind the more resistant sandstone layers of the Table Mountain Group. Over time, weathering and erosion sculpted the mountain into its characteristic plateau, providing a dramatic contrast to the surrounding landscape.

The Cape Peninsula showcases a diverse geological history through its three main rock formations, each with distinct characteristics and ages. **The Malmesbury Group**, approximately 540 million years old, comprises dark grey mudstones and lighter-coloured sandstones visible on Signal Hill and the lower slopes of Devil's Peak. The Cape Granite, also around 540 million years old, stands out with its hardness and coarse-grained texture, featuring large white feldspar crystals, shimmering flakes of black mica, and grey glassy quartz. Serving as the foundation for much of the Table Mountain Chain, notable granite outcrops can be observed at Boulders, Chapman's Peak, and Lion's Head. The Table Mountain Group, a younger formation at 520 million years old, is further divided into the Graafwater Formation, characterised by red and purple-hued sandstone

and mudstone; the Peninsula Formation, consisting of light grey, pebbly sandstones and forming the bulk of Table Mountain; and the Pakhuis Formation, found at the summit of Table Mountain and recognised by glacially deposited pebbles of sandstone. This geological diversity on the Cape Peninsula provides a fascinating glimpse into the Earth's intricate and dynamic history.

The biodiversity of Table Mountain is closely linked to its geology. The nutrient-poor soils derived from the weathering of Table Mountain Sandstone create a challenging environment for plant life. As a result, the mountain is home to a unique array of flora, including the iconic fynbos vegetation, which has adapted to the harsh conditions and contributes to the rich ecological diversity of the Cape Floral Kingdom.

Table Mountain's geological significance extends beyond its natural beauty. The mountain is a UNESCO World Heritage Site, acknowledging its role as a geological and ecological treasure. Scientists continue to study its formations to unravel the mysteries of Earth's history and gain insights into the processes that have shaped landscapes across the globe.



1909, G.S. Smithard, J.S. Skelton, How Table Mountain got its Cloud

Mist and Myth: Table Mountain's Tablecloth

Table Mountain's distinctive tablecloth cloud formation results from orographic lift, a meteorological phenomenon closely tied to the mountain's unique topography. Here's a brief explanation of how the tablecloth cloud forms:

Moist Air from the Atlantic Ocean The prevailing westerly winds carry moist air from the Atlantic Ocean toward the Cape Peninsula, where Table Mountain is located.

Orographic Lift: As this moist air encounters the elevated terrain of Table Mountain, it is forced to rise. This upward movement is known as orographic lift. The air is lifted along the windward side of the mountain, and as it ascends, it cools adiabatically.

Condensation: As moist air rises and cools, it reaches the dew point—the temperature at which it becomes saturated with moisture. At this point, water vapour in the air condenses into tiny water droplets or ice crystals, forming a cloud.

Cloud Formation: The cloud typically forms on the windward side of the mountain, shrouding it in a mist or cloud resembling a tablecloth draped over the flat summit. This phenomenon is particularly prominent when the wind is strong, and the air is laden with moisture.

Dynamic Conditions: The tablecloth cloud is a dynamic feature that can change rapidly. As air continues to flow over the mountain, it descends on the leeward side, creating drier and clearer conditions. On the other side, this descent is known as the rain shadow effect.

Local Microclimates: The tablecloth cloud formation creates unique microclimates on Table Mountain. The interaction between the mountainous terrain and atmospheric conditions leads to varying weather patterns and visibility at different altitudes.



BASIC SAFETY RULES OF HIKING TABLE MOUNTAIN

1. Don't hike alone; four is the ideal number

2. Choose your route carefully and stick to it. Allow yourself enough time - start early. Inform someone of your route and what time you're expected back.

3. Choose a hike leader and walk at the pace of the slowest member. 4. If lost - don't split up. Rather try to retrace your steps. Remember that climbing down is more difficult than climbing up.

5. Always take waterproof clothing, even in mid-summer, and wear walking shoes or hiking boots. Wear a hat or cap and sunblock in summer. Weather changes rapidly.

6. If lost or forced to stop because of bad weather, stay together and remain in one place. Find the closest shelter from wind and rain. In case of injury, take time to assess the situation. Then send two people for help and let the third remain with the injured person. If possible, mark the position on a map and send it with

8. Stick to well-used paths, which will be indicated on the Park's hiking map and read the warnings on this map. Don't take shortcuts and especially don't wander into ravines.

9. Always take enough water, especially in summer, and food in case of a delay. Watch the weather and time, and turn back before you start running late or if bad weather threatens.

10. Take a fully-charged cellphone. Some parts of the Park do not have cellphone reception, but you will always be able to reach a place where you can use a cellphone more quickly than you'll get to a landline

Three Rules for Personal Security

those going for help.

As Table Mountain is an urban park, please exercise the same common sense and security precautions that you would anywhere else in the world.

- 1. Do not attract unwanted attention by openly displaying cash, cameras or other valuables.
- 2. If you are confronted by a criminal, **don't resist.** Hand over your goods as resistance might incite a mugger to violence.
- **3. Program emergency numbers into your cellphone** before your hike.

Emergency Numbers Main Emergency Telephone: 086 110 6417

SAPS (South African Police Service): 10111 (021 10111 on mobile) Cape Town Emergency Services: +27(0)214807700 Cape Town Central OPS Centre: +27(0)21 467 8002 All of these call centres are primed to respond to incidents on TMNP and investigate suspicious activities.

Other numbers which could come in handy: NSRI (National Sea Rescue Institute): 082 911

Table Mountain Cable Car Company: +27(0)214240015 (This safety information is taken from the **South African National Parks** website)

ANIMALS SIGHTINGS

Keep a keen eye out for the playful dassies, a common sight along the rocky slopes. Marvel at the aerial acrobatics of the majestic **Verreaux's eagles** as they gracefully soar above, their wings catching the thermals. Discover the vibrant hues of indigenous bird species, including the **Cape sugarbird** and the elusive orange-breasted sunbird in the fynbos-covered expanses.

73 Loop St, Cape Town City Centre, Cape Town



go thát way

+27 (0)76 408 4185

Ask us to style

bookings@gothatway.co.za | haylev@gothatway.co.za www.gothatwaycapetown.co.za Design and Illustration by Rebecca Hayter | bexstjohn@gmail.com

With special thanks to Tony Lourens from Blue Mountain Adventures on his expertise and love for hiking and climbing in the Cape mountains. For any guiding queries contact him on www.bluemountainadventures.co.za

Table Mountain - Table Mountain, Cape Town: A Natural Wonder, https://

- Bell, Charles, and Jan van Riebeeck. "History of Cape Town South Africa, Cape of Good Hope History." South Africa Tours, Travel, https://www.south-africa-tours-and-travel. Geldenhuys, Linda Louise, et al. "Setting the Table for Mountain Tourism: The Case of a
- South African National Park." Mountain Tourism: Experiences, and Sustainable Futures, CAB International, 2016, pp. 310-312.
- Helm, Charles, and Andrew Carr. "World's oldest "Homo sapiens' footprint identified on South Africa's Cape south coast." The Conversation, 23 May 2023, https://theconversa com/worlds-oldest-homo-sapiens-footprint-identified-on-south-africas-cape-south-"The History about Table Mountain." Hike Addicts, https://www.hikeaddicts.com/history/.
- Merwe, Floris. "A historical overview of the table mountain as an icon for recreation in South Africa." African Journal for Physical, Health Education, Recreation and Dance, vol. Moll, Glen. Table Mountain: A Natural Wonder. Western Cape Branch of the Wildlife Society of Southern Africa, 1987.
- "Natural & Cultural History Table Mountain National Park SANParks." South African National Parks, https://www.sanparks.org/parks/table-mountain/explore/natural-
- Nell, Leon. The West Coast: From Melkbos to the Orange River. Struik Nature, 2021.

 "Table Mountain, Cape Town." South African History Online, 15 January 2024, https://www. sahistory.org.za/place/table-mountain-cape-town.
 "WHAT IS WORLD ENVIRONMENT DAY." World Environment Day, https://www.

Disclaimer: This travel brochure and the information contained within are designed to serve as

worldenvironmentday.global/about/history.

a general resource for informational purposes only. Although we strive to maintain updated and accurate information, we cannot guarantee the completeness, accuracy, reliability, or suitability of the content. Any reliance placed on the information provided in this brochure is done so strictly at the user's own risk. The website and its owners disclaim any responsibility or liability for negative consequences, whether current or eventual, arising from the use of this website and the information herein. The brochure's owner accepts no responsibility for its unavailability or the removal of any printed information. Links to other sources are provided in good faith, and while we endeayour to ensure their relevance, we have no control over the content and availability of those sources. Content on linked websites may change over time, and users are encouraged to verify information through the provided link. Copyright: Go That Way

9:00 • 11:00 • 13:00 • 15:00 Bookings only for weekend Tour Cape Town



Phone: 021 591 0323


Traditional Indian Menu and Indian Street Food In a Most Secured

Place in Cape Town.

Dine At An Award Winning Restaurant



Tel/Fax: +27 21 404 1967



Open Monday to Friday Guided tours begin at:

Groote Schuur Hospital Main Road, Observatory

Old Main Building



Wires to the Summit

Getting into a strange-looking car hanging from large wired cables to be swiftly transported hundreds of metres to the tabletop of the famous mountain was not everyone's idea of fun. On the contrary, thrill-seeking hikers and climbers were keen to stop along the way to take in the breathtaking views we now know so well.

It wasn't until the late 1870s that locals began looking into easier, quicker and more accessible routes to reach the top of Table Mountain. Financial constraints, uncertainty, and major wars set back the progress of this solution. South Africa was a British colony, and therefore negatively affected by World War I, which ended in 1918. If not for these setbacks, old railway tracks might have been laid into the slopes of Table Mountain. Fortunately, this plan had to be shelved. After the war, a group of wealthy and influential businessmen implemented plans proposed by the esteemed Norwegian engineer Trygve Stromsoe. In 1926, the groundwork for the present-day Table Mountain Cableway was laid.

In 1927, an erection ropeway on the west side of the cable stations was constructed. It had an open box carrier nicknamed the "soapbox," a fearfully swaying means of travel for heavy materials and construction staff. Three years later, on October 4, 1929, the first passengers were **transported to the summit.** The cable car weighed about three tons, could carry 23 passengers at a time, and carried 2 million people in total before it finally retired in 1974.

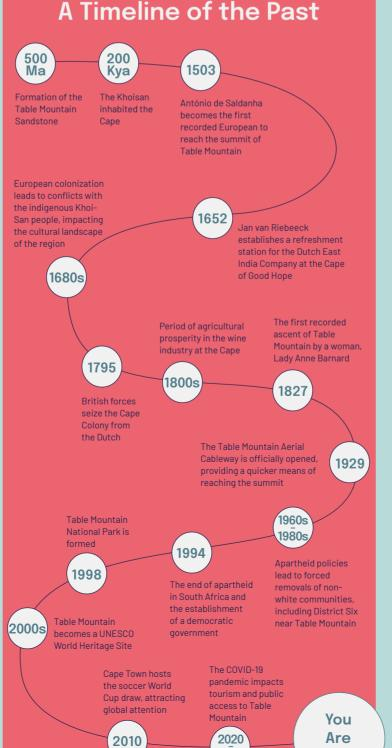
The second upgrade was a lighter car that allowed for 28 passengers and new safety features.

At first, steam engines powered the cableway, but electric motors later replaced them in the 1950s. In 1997, significant upgrades were implemented—a new cable car that could accommodate 65 passengers and a 360-degree revolving floor. Today's cable cars are swift, secure, and boast impressive rotating features, carrying hundreds of thousands of visitors to the summit of Table Mountain each year in a spectacular manner.





The modern cable car



2021

Here